E&S Resource Page WEEK 10 Pilgrims at Plymouth: Why They Came

Pilgrim Coloring Pages are available at the end of this PDF

DAY 2

Activity 4. Blank Map of Pilgrim Voyage available in Explorers Maps on the Resource Page: https://cultivatedlearning.org/es/.

If you want to start a detailed map journey from Scrooby to Holland and then out, see the "Europe in the 1600's" map options below. There are two options to print for your kids (plus an answer key). They can either have them just mark the spots without labeling on the side, or if you want to have them do oral review without prompting them with the correct sequence, there is a blank map. Finally, we have a KEY that shows each location. This is a great activity that you can start this week with marking Scrooby and then the two escape attempts. Next week you can finish with departing...

DAY 4

Activity 2. Pilgrim timeline template "Explorers & Settlers Timeline" Activity 5. Winter scenes in Holland in 1917 https://youtu.be/KfBzTAC4Q30

MAP KEY

Europe in The 1600's Pilgrim Path to Freedom

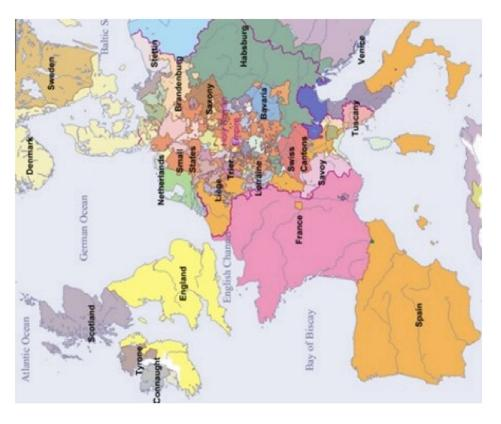


- 1. Scrooby
- 2. First Escape Attempt
- 3. Second Escape Attempt
- 4 Amsterdam
- 5 Leiden
- 6. Southhampton
- 7. Dartmouth
- 8. Back to Plymouth
- 9. Across the Atlantic



Europe in the 1600's

Pilgrim Path to Treedom

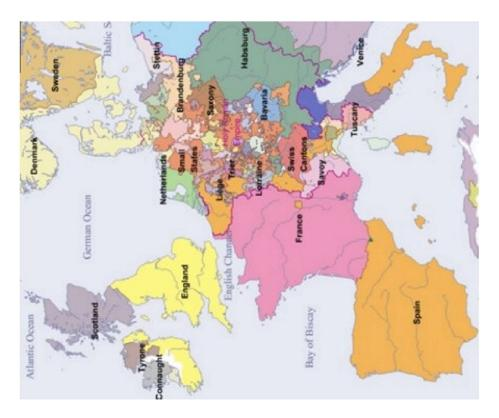


Scrooby
First Escape Attempt
Second Escape Attempt
Amsterdam
Amsterdam
Leiden
Southhampton
South



Europe in The 1600's

Plarim Path to Treedom










Cultivated LEARNING. ORG









Cultivated LEARNING. ORG















"The boys and girls . . . went to the beach to dig clams"











Cultivated LEARNING. ORG